Goona POWERTRIP with FURUND



Go on a POWER TRIP

with the most powerful MFD series available.







HYBRI

TZT16F - 16" ALL GLASS IPS DISPLAY

This lightning-fast 16" Multi Function Display features a sleek edge-to-edge glass display that delivers ultra-clear images from any angle. This MFD will not only make your helm functional but will also add style and ergonomics.

1

TZT19F - 19" ALL GLASS IPS DISPLAY

Experience navigation like never before with this stunning and powerful 19" Multi Function Display. Imagine having one or multiple units on your helm, giving you a conning station that makes it look like you're the captain of a sci-fi spaceship!

TZT9F/TZT12F - 9" & 12" HYBRID CONTROL IPS DISPLAY

Hybrid controls enhance these 9" & 12" Multi Function Displays, making them easy and intuitive to use under any sea conditions. Rest your hand on the RotoKey[™] as you crash through the waves, and navigate easily to your charted destination.

It has all **THE POWER** you've wanted...and more.

 \cdot Powerful quad-core processor for lightning-fast response

- Built-in Dual Channel 1kW TruEcho CHIRP™ (TZT12F/16F/19F only) & CW Fish Finder
- · High-power 2/3/5kW* TruEcho CHIRP™ "Deep Impact" Fish Finder Amp (TZT12F/16F/19F only)
- Power-packed 100W & 200W NXT Solid-State Doppler Radars (DRS12A/DRS25A-NXT only)
- \cdot 24" and NEW 19" Solid-State Doppler Radome Antenna options (DRS4D-NXT and DRS2D-NXT)
- Deep water Multi-Beam Sonar for up to 300m depth & 200m side scan, NEW Personal Bathymetric Generator (PBG)
- \cdot NEW game-changing Fish-It & Drift-It feature designed to save time, fuel, and increase fish catch
- "NavNet Command Center" allows control of up to five 3rd party devices using a built-in HTML browser
- \cdot Large 19" and 16" multi touch IPS display for maximum brightness
- \cdot Hybrid Control 12" and 9" display with RotoKey $^{\rm TM}$ and buttons for added accessibility
- \cdot Pin Code Lock require an optional password to access your TZtouch3 upon startup
- \cdot NEW Video Converter Kits stream compatible Sonar and Radar video data directly to TZtouch3 MFD
- *Requires optional DI-FFAMP: Connect a 5kW or 10kW transducer when using the BT-5, power output is 3kW; not compatible with TZT9F



THE BENCHMARK FOR RADAR

Furuno NXT Solid-State Doppler Radars pack power like never before. From the DRS2D-NXT/DRS4D-NXT dome to the 200 Watt DRS25A-NXT open array, you will get dynamic features like Target Analyzer[™], Fast Target Tracking, Bird Mode, and Rain Mode.



HIGH-POWER TruEcho CHIRP[™] FISH FINDER AMP

Introducing Deep Impact - DI-FFAMP, a high-power TruEcho CHIRPTM Fish Finder amp designed specifically to work with NavNet TZtouch3. This 2kW or 3kW TruEcho CHIRPTM Fish Finder amp gets you down to the deepest waters to find your catch. You can even connect a 5kW or 10kW transducer!

(BT-5 required for 5kW/10kW transducers; DI-FFAMP not compatible with TZT9F)



PIN CODE LOCK

The PIN CODE Lock feature allows you to optionally require a four-digit password to be entered upon startup, keeping your data safe against theft.



DEEP WATER MULTI-BEAM SONAR

Real-time 120° port-starboard up to 200m (over 650 ft.) depth and viewing of the water column and seabed directly under the boat 300m (nearly 1,000 ft). The DFF-3D allows you to explore fishing spots and find fish in deep water faster than conventional single beam Fish Finders, plus make your own shaded relief charts with the new PBG (Personal Bathymetric Generator) feature.

Because finding your HAPPY PLACE shouldn't be difficult.



Top Edge Swipe - Quick Page



Left Edge Swipe - NavData



Right Edge Swipe - Shortcut

tide O ASPA I HARDAN

6.879 11

-	1. 100	14/	
	1 11	14	1. \
A Carton	0 74	19 19 10 1	(AP-71
ite:			
-		100	
and the second s		Name Description	
Intelliging 1			
Machania		the second se	
Auto Tage.		1000	
Tardine I		INCOME	
ineline)		the Property lies	-
and layour		Paul and	-
- Contractory of the local division of the l			

Bottom Edge Swipe - Layers

That's why we made it as **EASY TO USE** as your phone!

We listened to you and worked tirelessly to make TZtouch3 the easiest MFD on the market to use...bar none. With edge-swipe features and single tap menu options, you're never more than a tap or swipe away from what you want to see or do. It's that simple.



LEFT EDGE SWIPE - NAVDATA

Swipe from the left to bring up your NavData box. Access general Nav Data from the Data tab or Appspecific data when on individual pages.



BOTTOM EDGE SWIPE - LAYERS

Swipe up from the bottom to view App Layers. Toggle commonly used items & layer them on your screen.



TOP EDGE SWIPE - QUICK PAGE

Swipe down from the top to select your Quick Pages. Think of these as similar to your car stereo presets. Easily set your favorites with a long press.



RIGHT EDGE SWIPE - SHORTCUT

Swipe from the right of the screen to bring up the menu of often-used functions, such as Tracks, Position Entry, Tides, ARPA, Fuel, CZone, and more.

12" and NEW 9" HYBRID CONTROL DISPLAY

Captains who have smaller boats know that when you are in rough sea conditions, it can be difficult to get an accurate tap on the screen. That's why we made our TZtouch3 12" and NEW 9" MFD with Hybrid Controls. You get the best of both worlds with a full multi touch display and a handy, built-in keyboard that features a RotoKeyTM, cursor pad and dedicated buttons.

- 1 Short press: Home, Long press: Settings
- 2 Short press: Event, Long press: MOB
- 3 RotoKey™
- Short press: Shift Screen Control, Long press: Full Screen
- 5 Cancel/Center
- 6 Cursor Pad
- 7 Short press: Function 1, Long press: Function 2
- 8 Power/Quick Access Page



When life throws a **CURVE**

here's how you stay on course.

TimeZero[™] Technology Is Faster Than Ever Before

TZtouch3 incorporates a fast quad-core processor so you can scroll, pan, and zoom in/out completely smooth & seamlessly. Plus, you can navigate in a 3D environment, offering you a realistic perspective and an expanded view of the area around your boat. The 3D chart perspective is perfect for planning and navigating routes.

12 68 *** 1

Here are all the **FEATURES YOU NEED** to make a good cruise great!

You will find them in every harbor around the world: everyday people who refuse to be constrained by how far they can see. The ones who go all in, because of their love for being on the water. They've inspired us to build a Chart Plotter that is not inhibited by standard features. Rather, we've created a Chart Plotter with speed & performance that allows you to pursue what thrills you...on any course you choose.





MAPMEDIA VECTOR & RASTER CHART LIBRARY


Freely choose the charts that fit your individual needs. MapMedia brings an extensive library to your TZtouch3 and makes it easy to select raster, vector or fishing charts. C-MAP as well as "Datacore by Navionics" vector cartography are optional charts that can be easily unlocked. MapMedia cartography integrates cutting edge algorithms with high-resolution image processing techniques to deliver a fusion of digital navigation charts and satellite photography.





SATELLITE PHOTOFUSION[™] & CMOR CHARTS (U.S. ONLY)

Satellite photography is included in most MapMedia charts and accessed using PhotoFusion[™]. Land areas (zero depth) are completely opaque, displayed as satellite photos on the chart. As the depth increases, the satellite image is merged with the chart data to provide you with added detail on seabed areas in shallow water, without losing vital chart information. CMOR's high-resolution, shaded-relief bathymetric bottom images help navigators identify suitable locations for fishing and diving (U.S. only).



VECTOR & RASTER DEPTH SHADING

A depth color scale can be applied to both 2D and 3D vector and raster charts. Transparency levels can be adjusted, so that chart data is visible beneath the color shading. This feature allows you to view water depths at-a-glance with vibrant colors. No more searching for depth numbers, when you can easily set depths to your specified colors.

Welcome to your GOANYWHERE

comman<u>d center.</u>









TZ PC Software

Cloud.MyTimezero.com

TZ iBoat iOS App

TZtouch3

NEVER LOSE WAYPOINTS, ROUTES OR SETTINGS AGAIN WITH TZ CLOUD

CLOUD

Create your routes at home using TZ Navigator, a web browser*, or TZ iBoat iOS App. Then you can retrieve them from the cloud & download to your TZtouch3. Also, create events on your MFD and retrieve them at home because the data is synchronized automatically & securely to My TimeZero. TZ Cloud also stores marks, routes, boundaries, photos, and catch data! (*Cloud.MyTimezero.com raster planning charts for US only)

An intelligent **CONNECTION** between boat and captain.

When you're out on the water, you want to be on top of your game.So, you train like the pros. You prep all of your equipment. And before you head out, you do your homework. The good news, TZtouch3 just made it all easier with TZ Cloud and the new TZ First Mate App.



NavNet VIEWER APP

Conveniently view instruments as well as the Fish Finder on your smart devices over the Wireless LAN network. Essential nav data such as Depth, Temp, Wind, COG as well as Engine info are accessible from the palm of your hand.



NavNet REMOTE APP

Take full control of your TZtouch3 in a whole new way. The NavNet Remote app allows you to operate and view your system with your smart devices remotely.

NavNet CONTROLLER APP

Also available is the NavNet Controller App, which allows you to control your TZtouch3 with a scroll pad, cursor pad, and dedicated keys.



TZ FIRST MATE APP KEEPS TRACK OF YOUR CATCH & LOCATION



87 17 88 18

You put in blood, sweat, and tears finding the perfect hot spot, and guess what, it paid off! Wouldn't it be nice to make a note of what you caught and how big it was? Now your TZtouch3 display can do that when you drop an event mark. Choose the species, enter length & weight, and even take a picture with your phone. View & edit the marks on your smart devices with the TZ First Mate App, TZ PC Software, or TZ iBoat.

Take your adventure FARTHER

knowing you will get home safe.

FURUND

GO BOLDLY KNOWING THAT YOUR RADAR WILL GET YOU & YOUR FAMILY HOME SAFELY

When you're serious about adventure, you will no doubt find yourself navigating at night, moving cautiously in the fog, and probably dodging the occasional squall. The good news is that you will have Furuno's high-power Radar to guide you every step of the way. Both the NXT Solid-State Doppler and the X-Class Radars have you covered for watching storms with Rain Mode, monitoring hazardous targets with Target AnalzyerTM (NXT-only), Fast Target Tracking, and even finding birds with Bird Mode.

More power means BETTER DETECTION of all the targets around you!

Are you ready to go on a Radar power trip? Experience high-power Radar and amazing target detection with Furuno's NXT and X-Class Radars. We juiced the power of our NXT Solid-State Doppler Radars to give you outstanding long-distance performance that matches their amazing close range capability.

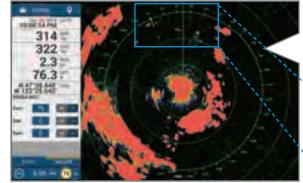


	DOME	OPEN A	RRAYS - 3.5',	4', OR 6'
NXT	DRS2D-NXT/DRS4D-NXT	DRS6A-NXT	DRS12A-NXT	DRS25A-NXT
X-CLASS	DRS4DL+	DRS6AX	DRS12AX	DRS25AX

DUAL RANGE MODE (Not available with DRS4DL+)

Simultaneous scanning technology produces a dual progressive scan to display & update two Radar pictures, both long & short range.¹ Autonomous control over gain & anti-clutter can be performed on each Radar presentation.² This can be used to have one screen with the gain set to locate birds and buoys, while you use the other Radar screen to navigate. ¹ Limited to 12NM on DRS-NXT Series, Combination Screens i.e. Bird Mode H Bird Mode, etc. not available

²: Auto Sea Mode, Gain, Rain/Sea Clutter not autonomous in Dual-Range Mode on DRS-NXT series



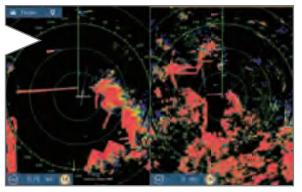
TARGET ANALYZER™

Target Analyzer[™] function displays targets that are approaching your vessel & automatically changes color to help you identify potentially dangerous targets. Green echoes are targets that are stationary or are moving away from you, while red echoes are hazardous targets that are moving towards your vessel. Target Analyzer[™] improves situational awareness and can increase safety by showing you which targets to watch (Available with NXT Radars only).



AIS TARGET TRACKING

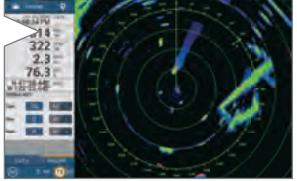
When connecting an FA-series AIS or FM-4800/4850 to your TZtouch3, AIS targets can be displayed on the Radar screen. The Automatic Identification System (AIS) improves safety during travel by sharing the status & position of your vessel with other AIS-equipped vessels nearby.



BIRD MODE

Bird Mode works by automatically adjusting the gain & sea settings for optimal visibility.







*1 Optionally connect a 5kW or 10kW transducer to DI-FFAMP using BT-5; DI-FFAMP not compatible with TZT9F.
*2 SiriusXM weather coverage is currently available only in U.S. and Canada. SiriusXM subscription required.





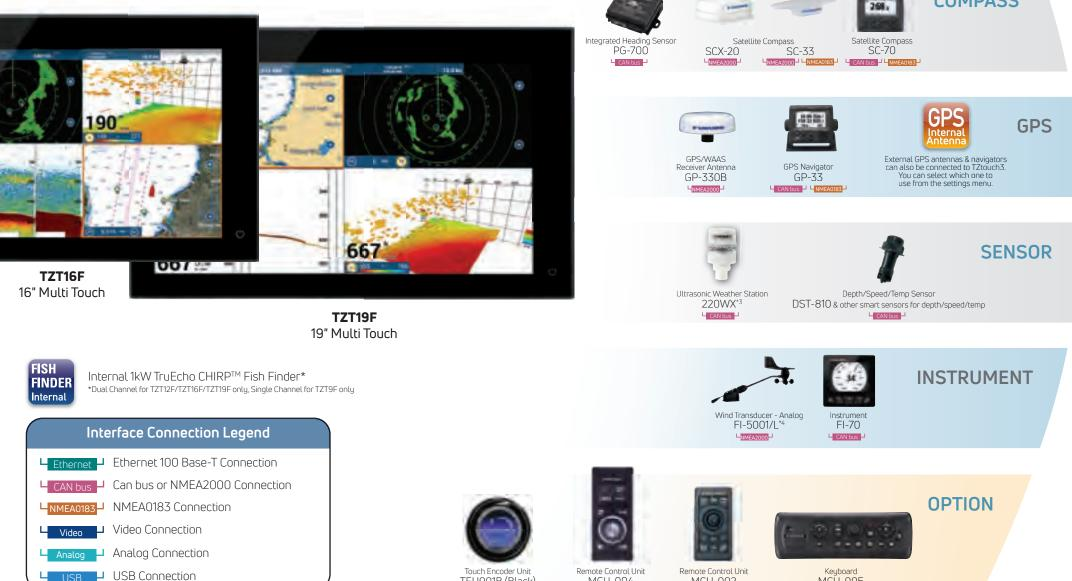


AUTOPILOT

NAVpilot-300 NMEA2000

NAVpilot-711C MMEA2000 MMEA0183

COMPASS



TEU001B (Black)

TEU001S (Silver)

MCU-004

LISB

MCU-002

USB

MCU-005

Ethernet

*3 220WX available only in U.S. and Canada. *4 Requires IFNMEA-IF Data Converter.

We gave you something TO CHIRP about!

12.0000 FM 153 1 158 1 4.8 2 53.13 1

643

GO DEEPER WITH MORE POWER THAN YOU THOUGHT WAS POSSIBLE

Anti-roll Gyro Stabilizers

FURUNO

FURUNO

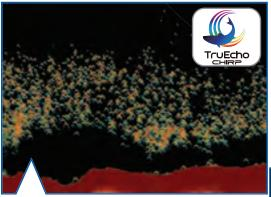
You spoke. We listened. And now we delivered! TZtouch3 incorporates a powerful internal 1kW TruEcho CHIRP[™] Fish Finder. For many, this is the perfect Fish Finder, but for some, they need even more. So, we proudly bring you **Deep Impact** (DI-FFAMP), a high-powered 2kW/3kW amplifier that connects to the internal TruEcho CHIRP[™] Fish Finder. But if that's not enough, Deep Impact allows you to connect a 5kW or 10kW transducer with the BT-5. Go big or go home!

We're pushing fishing **TECHNOLOGY** to its limits and it feels good.

Welcome to the future of high-powered, deep dropping, full-featured Fish Finders. We're not talking about your daddy's Fish Finder. We took our commercial fishing know-how and put it into TZtouch3, giving you capabilities that a recreational line of Fish Finders has never seen. Reach unfathomable depths with Deep Impact!



CCU-FISH

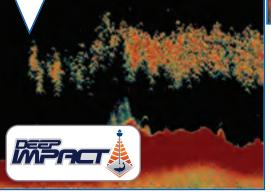


DEEP IMPACT TruEcho CHIRPTM AMP

High-powered TruEcho CHIRP™ is available for TZtouch3 by interfacing the Deep Impact (DI-FFAMP) to the internal Fish Finder (except TZT9F). Deep Impact boosts your power to a 2/3 kW CHIRP Fish Finder. High-powered TruEcho CHIRP™ ensures that your echoes come back strong & clear at every depth range, displaying fish targets and bottom structure with amazing clarity.

FIND MORE FISH WITH TruEcho CHIRP™

The internal 1kW TruEcho CHIRP™ Fish Finder inside TZtouch3 is designed to operate across a wide range of frequencies utilizing a broadband transducer and delivers significant advantages to signal clarity & target definition. Due to the constant sweeping of frequencies, it is capable of gathering more & higher guality data than traditional Fish Finders. The TZT9F is a singlechannel, while the TZT12F/16F/19F all utilize a dual-channel 1kW TruEcho CHIRP Fish Finder.





BOTTOM DISCRIMINATION DISPLAY & ACCU-FISH[™] FISH SIZE ANALYZER[™]

Bottom Discrimination provides detailed information about the composition of the seabed & organizes it into four different categories: Rocks, Gravel, Sand, and Mud.

The ACCU-FISH™ algorithm analyzes echo returns in order to compute individual fish size. The algorithm is capable of calculating fish size ranging from 10 cm up to 199cm (>4" to <78") long. Fish depth can also be displayed.

*Feature works with certain transducers. Check to ensure your transducer is compatible. **In some instances, fish size indicated on the TZtouch3

may differ from its actual size. Please carefully read the operator's manual before utilizing this feature.

NEW FEATURE: FISH-IT & DRIFT-IT

Tap on a fishing location such as a pinnacle, wreck, artificial reef, point, or any place on the screen to activate. Fish-It staus active until you tap the stop sign on the top display.

Once a Fish-It point has been selected, the Drift-It feature can be activated on the data bar. Once activated, Drift-It automatically calculates your drift starting location to allow a perfect drift over the Fish-It spot.



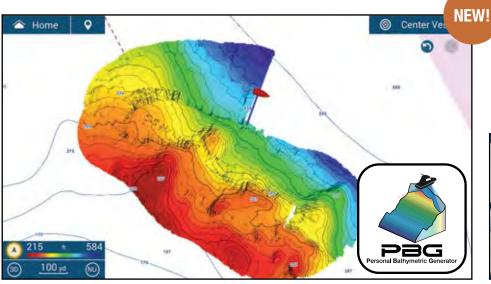
Drift-It will save time and fuel by eliminating the guesswork in determining vessel drift in challenging wind and current conditions.

ADDITIONAL FISH FINDER OPTIONS

In addition to the built-in Fish Finder, you can also connect the DFF3, BBDS1, OR DFF-3D via Ethernet.

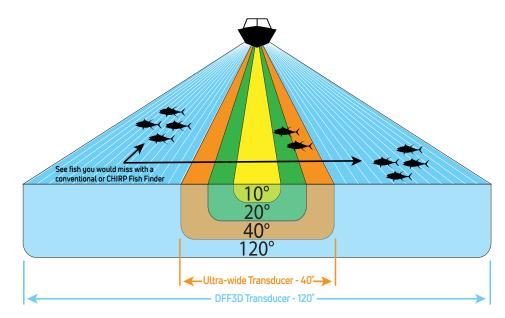
More power to see 120° **PORT-STARBOARD** giving you an edge over the competition.

Normal down-sounding Fish Finders have a beam angle of 40° or less. But with the DFF-3D Multi Beam Sonar, you see 120° port-starboard for 200m (650+ ft). Plus, with the power of the DFF-3D, you can see fish directly below the boat 300m (nearly 1,000ft). When you match this with the Deep Impact TruEcho CHIRP[™], you'll have the ultimate fishing machine!




BATHYMETRIC SHADED RELIEF MAPS

Quickly create your own PBG (Personal Bathymetric Generator) Shaded Relief Maps using TZtouch3 and the DFF-3D. Instead of just one depth per point, the DFF-3D provides 50 points. Discover new fishing hot spots and save them to the cloud, so you can return again and again! Bottom images are drawn with shaded relief, depth contours, and variable colors, making it easy to identify hidden structure and ridges that hold fish in a simple, easy-to-interpret presentation. Multiple color palettes are available, including the ability to show contour lines only. The area each ping covers is approximately twice the depth at the time of recording, so at a depth of 100 meters, a 200 meter-wide area is displayed and recorded to your NavNet TZtouch3 MFD.




The DFF-3D Multi Beam Sonar operates at 165kHz, giving you fantastic depth penetration while still displaying echoes in high-resolution. Compared to a 40° ultra-wide transducer, you will see 3-times the area around your boat, helping you to find fish you might have otherwise missed. Plus, you can see which side of the boat they are on!



USE DFF-3D WITH YOUR FISH FINDER

This is a powerful combination that helps you get on the fish like never before. Use your standard Fish Finder on low-frequency to go deep (left side of the screen) and then use the DFF-3D for your highfrequency to see fish in the water column. With the 3D History and Triple Beam Modes, you can easily see which side of the boat the fish are located, so you know where to drop your line.



EASILY SEE WHERE TO DROP LINES

When you find fish, you can quickly drop a mark on your Chart Plotter and activate Fish-It & Drift-It. Then looking at the DFF-3D's Cross Section and Side Scan Modes (right side of the screen), you can easily determine which side of the boat the fish are on, how deep they are, and how far out from the boat they are swimming. It's almost like you have a tracker attached to them!

Build the ultimate **NAVIGATION SUITE** customized to your specific needs.

The beauty of NavNet TZtouch3 is its scalability - systems can be as big or small as you need. Add, change or remove AIS, VHF, Compass, Weather and other sensors as needed to dial in your dashboard, whether fishing, cruising or sailing.

MARINE WEATHER FORECASTING

The TZtouch3 weather tool is completely free & easy to use, giving you unlimited access to weather forecasts worldwide 24 hours a day provided by NavCenter. Select the coverage you want, what type of data you need and for what time period, then you simply download the data.

Also available on TZtouch3 is the BBWX4 SiriusXM Satellite Weather Receiver. Get up-to-date weather info/forecasting, plus play your favorite SiriusXM Satellite Radio channels. (U.S. & Canada only)



FA-40 & FA-70 AIS RECEIVER & TRANSPONDER

The FA-40/70 AIS receives the vessel name, call sign, position, COG, SOG, and other useful information from surrounding vessels. The FA-70 is a Class-B+ AIS that transmits your vessel information at higher power & faster rates than typical Class B units for added awareness. SOTDMA guarantees an AIS time slot allocation, making you visible in congested waters.





FM-4800/4850 VHF/DSC/GPS/AIS/HAILER

The FM-4800/4850 is a marine VHF Radiotelephone with built-in Class D DSC, GPS Receiver*, AIS Receiver, and Simplified Loud Hailer with intercom. Its built-in AIS Receiver can be used to overlay AIS targets on your TZtouch3 & the GPS receiver can be used for a backup. *: GPS Antenna required for FM4850.

FISH MAPPING BY SIRIUSXM

nta Cruz

Sor Light

SiriusXM Fish Mapping provides Fishing Recommendation Areas for up to 6 fish species such as Tuna, Billfish, Swordfish, Kingfish, Wahoo, and Mahi. Fish Mapping also provides information such as Water temperature, SST contours, subsurface temperatures up to 30m, temperature contours, weed lines, plankton concentrations and front strength, sea surface anomalies, etc. (U.S. & Canada onty)

NEW!



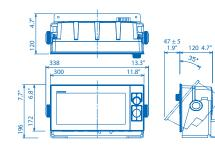
SCX-20 SATELLITE COMPASS

The SCX-20 enhances the performance of onboard TZtouch3 sensors such as Radar, Chart Plotter, Fish Finders, Sonar, and Autopilot. The unprecedented quad antenna design of the SCX-20 makes it capable of calculating extremely accurate heading, pitch, roll, and heave information.

Specifications - NavNet TZtouch 3

		NavNet TZtouch3 MFDs		
MODEL	TZT9F	TZT12F	TZT16F	TZT19F
DISPLAY UNIT				
Туре		Color TFT multi touc	h In-Plane Switching (IPS) LCD	
Screen Size	9" Wide	12.1" Wide	15.6" Wide	18.5" Wide
Screen Resolution	HD 1280x720	WXGA 1280 x 800	FHD 1920 x 1080	FHD 1920 x 1080
Screen Brightness	1000 cd/m2(typical)	900 cd/m2 (typical)	1000 cd/m2 (typical)	900 cd/m2 (typical)
Display Colors		16,770,000 colors (Chart P	Plotter), 64 colors (Radar/Fish Finder)	
Language	Bulgarian, C	hinese, Danish, English (USA/UK), Finnish, French, Germa	an, Greek, Italian, Japanese, Norwegian, Portuguese, Russiar	n, Spanish, Swedish
GPS/WAAS				
Receiver Type		GPS: 72 channels, SBAS: 1 channel (C/A mode, WAA	S)	
Receiving Frequency		L1 (1575.42 MHz)		
Time to First Fix		100 s (cold start)		
Accuracy		10 m (GPS), 7 m (MSAS), 3 m (WAAS)		
Position Update Interval		0.1 s (10Hz)		
CHART PLOTTER	T			
Cartography	MapMedia mm3d chart (CMOR(U.S. only)/C-MAP/Navionics/NOAA)			
Memory Capacity	30,000 user points, 30,000 points for ship's tracks, 200 planned routes (500 points per route)			
Alarms	Anchor Wa	atch, XTE, Depth*, Speed, Sea Surface Temperature*, Trip I	Distance, Fuel Gauge*, Wind Alarm*, Boundary Alarm (*exter	mal data required)
RADAR				
Display Modes			up *Heading input required.	
Echo Trail			s, 6 mins, 15 mins, 30 mins and continuous	
Target Tracking		· · ·	s can be tracked with DRS-NXT Series Radar)	
Radar Alarms		Guard Zone, CPA/TCPA, T	rigger, Video, Azimuth, Heading Line	
FISH FINDER				
Transmit Frequency			CHIRP: 40kHz to 225kHz	
Transducer	300/600 W or 1 kW* *Matching box MB1100 required for some FURUNO transducers.			
Display Range			m, shift: 0 to 1,200 m	
Display Mode		ACCU-FISH™, A-Scope, Auto (Fishing/Cruising), Re	ezBoost [™] , Bottom Discrimination, TruEcho CHIRP [™] and CW	
Picture Advance		8 steps: x4, x2,	x1, 1/2, 1/4, 1/8, 1/16, stop	
Fish Finder Alarms		School of fish, Sc	hool of fish for bottom lock	

Multi Function Display (Tabletop Mount) TZT9F 3.5 kg 7.7 lb



Multi Function Display (Flush Mount) TZT9F 3.3 kg 7.3 lb

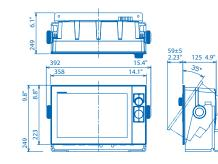
11.8"

00

23 0.9"108 4.3" 150 5.9"

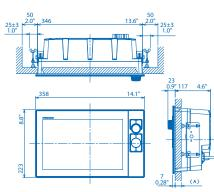
25±3 2.0



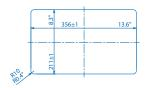


*Bracket is optional

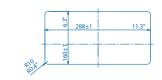
Multi Function Display (Flush Mount) TZT12F 5.1 kg 11.2 lb



Multi Function Display Flush Mount TZT12F Cutout Dimension



Multi Function Display Flush Mount TZT9F Cutout Dimension

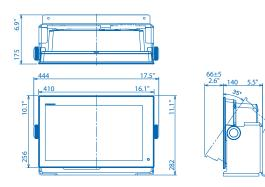




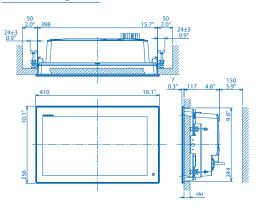
Specifications - NavNet TZtouch 3 Continued

		NavNet TZtouch3 MFDs contir	nued	
MODEL	TZT9F	TZT12F	TZT16F	TZT19F
INTERFACE				
CAN bus/NMEA2000			Port	
Input		.37, 127245, 127251, 127257, 127488, 127489, 125505, 128259 08, 129809, 129810, 130306, 130310, 130311, 130312, 130313		
Output	126992, 12	26993, 126996, 127250, 127251, 127257, 127258, 128259, 128 130306, 130310, 130311, 13	i267, 128275, 129025, 129026, 129029, 129033, 129283, 129 0312, 130313, 130314, 130316	284, 129285,
NMEA0183			Dutput Port	
Output		AAM, APB, BOD, DBT, DPT, GGA, GLL, GNS, GSA, G	SV, RMB, RMC, RTE, TTM, VDM, VTG, WPL, XTE, ZDA	
LAN	1 Port (100 BASE-TX)		2 Ports (100 BASE-TX)	
USB	1 Port (USB 2.0) for control unit	1 Port (USB 2.0) for touch monitor and control unit:	1 Port (USB 2.0) for touch monitor	and control unit: 1 Port USB output
Video I/O		Input: 2 Ports (NTSC/PAL) Output: 1 Port (HDMI 720p)	Input: 2 ports (NTSC/PAL) and 1 port HDI Output: 1 por	MI 1920 x 1080p or less (progressive only) t(HDMI 1080p)
AUX I/O		2 Ports (Event Switch and External Power Switch) and 1 Port Buzzer Output		
SD Card Slot		1 Micro SD Card Sl	ot (Micro SDXC, rear)	
Wireless LAN		IEEE802.11b/g/n, Transmit freque	ncy: 2.412 to 2,462 GHz, 11dBm max	
Transducer	1 Port x MJ10 pin	1	Port x MJ12 pin for transducers, 1 Port x MJ7 pin for DI-FFA	MP
ENVIRONMENT				
Temperature (IEC60945)		-15°C	to +55°C	
Relative Humidity		93% or le	ss at +40° C	
Waterproofing		1	P56	
POWER				
		12-2	24 VDC	
	2.6 - 1.3 A	2.3 - 1.2 A	4.3 - 2.2 A	4.7 - 2.3 A
Rectifier (option)		100/110/115/220/230) VAC, 1 phase, 50/60Hz	

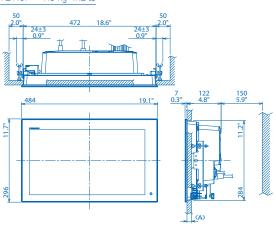
Multi Function Display (Tabletop Mount)* TZT16F 6.7 kg 14.7 lb



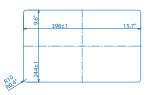
Multi Function Display (Flush Mount) TZT16F 5.9 kg 13.0 lb



Multi Function Display (Flush Mount) TZT19F 7.8 kg 17.2 lb



Multi Function Display Flush Mount TZT16F Cutout Dimension



Multi Function Display Flush Mount TZT19F Cutout Dimension



*Bracket is optional

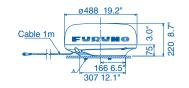
Specifications - NavNet Series Radar

мог				NavNet SERIES RADA	R SENSOR			
MOD	JEL	DRS4DL+	DRS2D-NXT	DRS4D-NXT	DRS6A-NXT	DRS12A-NXT	DRS25A-NXT	
ANTENNA								
Туре		ø480 mm Radome (19°)	ø488 mm Radome (19")	ø610 mm Radome (24*)	ø1036 mm Open (3.5') 1255 mm Open (4') 1795 mm Open (6')	ø1036 mm Open (3.5') 1255 mm Open (4') 1795 mm Open (6')	ø1036 mm Open (3.5') 1255 mm Open (4') 1795 mm Open (6')	
Beam Width	Horizontal	5.2°	5.2° typical (-3 dB) Adjustable between 2.6° and 5.2° (effective with RezBoost™ control)	3.9° typical (-3 dB) Adjustable between 2° and 3.9° (effective with RezBoost™ control)	2.3°/1.9°/1.35° (effective with RezBoost™ control)	2.3°/1.9°/1.35° (effective with RezBoost™ control)	2.3°/1.9°/1.35° (effective with RezBoost™ control)	
	Vertical	25°	25	5°	22°/22°/22°	22°/22°/22°	22°/22°/22°	
Antenna Rotal	tion Speed	24 rpm			8 rpm range coupled or 24 rpm fixed ange mode, speed is limited to 24 rpm			
RF TRANSCEI	IVER							
Frequency		9410 ± 30 MHz		CH2: 94	380 MHz (PON), 9400 MHz (QON) 400 MHz (PON), 9420 MHz (QON) 420 MHz (PON), 9440 MHz (QON)			
Pulselength &	¥ PRR	S: 0.08 µs/360 Hz (0.0625 to 0.5 NM) M: 0.3 µs/360 Hz (0.75 to 2 NM) L: 0.8 µs/360 Hz (3 to 36 NM)	PON: 0.08 μs to QON: 5 μs to 1	i 1.2 μs/1100 Hz I8 μs/1100 Hz		P0N: 0.04μs to 1.2μs/ 700Hz to 200 Q0N: 5μs to 48μs/ 700Hz to 2000	OHz Hz	
Peak Output P	Power	4 kW	Solid-State, 25 W			Solid-State, 100 W	Solid-State, 200 W	
Range Scales		0.0625 to 36* NM	* In dual range mode, range is * In dual range		0.0625 to 72* NM * In dual range mode, range is limited to 12 NM	e is 0.0625 to 96* NM * In dual range mode, range is limited to 12 NM		
Bearing Accur	ласу	±1°						
INTERFACE								
Ports				LAN: 1 port, Ethernet, 100Ba	se-TX RJ45			
ENVIRONME	NT							
		Temperature: -25°C to +55°C, Waterproofing: IPX6	Temperature: -: Waterproo	25°C to +55°C, ofing: IP26	Temr	perature: -25°C to +55°C, Waterproofing	: IP56	
POWER SUPP	PLY							
		12-24 VDC, 2.1-1.0 A	12-24 VDC	, 2.5-1.3 A	12/24 VDC, 9.5/5.0 A	24 VDC, 5.0 A	24 VDC, 5.6 A	

19" Radome Radar Sensor DRS4DL+ 5.7kg 12.6 lb

19" Radome Radar Sensor DRS2D-NXT 6.5 kg 14.3 lb

24" Radome Radar Sensor DRS4D-NXT 7.3kg 16.1 lb





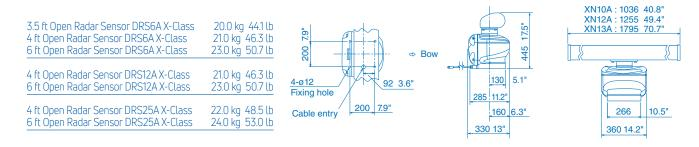


3.5 ft Open Array NXT Radar22kg48.5 lb4 ft Open Array NXT Radar25kg55.1 lb6 ft Open Array NXT Radar27kg59.5 lb



Specifications - NavNet Series Radar Continued

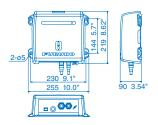
NavNet SERIES RADAR SENSOR continued				
DRS6A X-Class	DRS12A X-Class	DRS25A X-Class		
ø1036 mm Open (3.5') 1255 mm Open (4') 1795 mm Open (6')	ø1255 mm Open (4') 1795 mm Open (6')			
2.3°/1.9°/1.35°	1.	9°/1.35°		
	22°/22°/22°			
	24/36/48 rpm range coupled or 24 rpm fixed			
	9410 ±30 MHz			
	0.08 μs/3000 Hz (0.0625 to 0.75 NM) 0.15 μs/3000 Hz (1 to 1.5 NM) 0.3 μs/1500 Hz (2 NM) 0.5 μs/1000 Hz (3 to 4 NM) 0.8 μs/600 Hz (6 to 9 NM) 1.2 μs/600 Hz (12 to 64 NM) 1.2 μs/550 Hz (72 to 96 NM)			
6kW	12kW	25kW		
	0.0625 to 96 NM			
	±1°			
	LAN: 1 port, Ethernet, 100Base-TX RJ45			
	Temperature: -25°C to +55°C, Waterproofing: IP56			
24 VDC, 4.0 A	24 VDC, 4.5 A	24 VDC, 5.6 A		
 24 YUU, HU N	24 VDC, 4.3 A	24 YDG, 3.0 M		



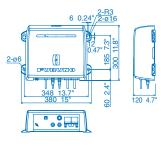
Specifications - NavNet Series Fish Finders

MODEL	NETWORK FISH FINDERS					
MODEL	DFF1-UHD	BBDS1	DFF3	DI-FFAMP		
TRANSCEIVER & DISP	PLAY					
Display Modes	Single (High or Low frequency), Dual (Both High and Low frequencies), Bottom-Lock, Bottom-Zoom, ACCU- FISH™, Bottom Discrimination, Marker Zoom, A-Scope	Single (50 or 200 kHz), Duat (50 and 200 kHz), Bottom- lock, Bottom-Zoom, ACCU-FISH™, Bottom Discrimination, Marker Zoom, A-scope	Single (high or low), Dual (high and low), Bottom-lock, Bottom-Zoom, ACCU-FISH™*, Marker Zoom, A-scope * with CA50/200-1T only	Single (High or Low frequency), Dual (Both High and Low frequencies), Bottom-lock, Bottom-Zoom, A-Scope		
Frequency	Dual frequency 30-70 & 175-225 kHz	Dual frequency 50 and 200kHz	The synthesized transducer works with dual frequencies between 28 and 200 kHz	26.6 to 242 kHz		
Broadband (CHIRP)	Available	N/A	N/A	Available 2 ch		
Range Scale	Max. 1,200m	Max. 1,200m	Max. 3,000m	Max. 3,000m		
Output Power	1kW	1kW	3kW	2kW/3kW/5kW/10kW*		
ENVIRONMENT						
Temperature	N/A		-15°C to +55°C			
Waterproofing	IP55	IP20	IP20	IP22		
POWER SUPPLY						
		12-24 VDC		12-24 VDC		
	30 W, 2.8-1.4 A	12 W, 1.1-0.4 A	30 W, 3.5 A	43.1 W, 3.2-1.9 A		
TRANSDUCERS (Spec	ify when ordering)					
	1 kW Broadband transducers by AIRMAR [®] <u>42-65 kHz</u> (low), <u>130-210 kHz</u> (high) CM265LH, B265LH (with temperature sensor) CM275LHW, B275LHW	600 W 50/200 kHz: 520-5PSD (Plastic, thru-hull), 520-5MSD (Bronze, thru-hull), 525-5PWD (Plastic, transom), 525STID-MSD (Bronze, thru-hull with speed/temp sensor), 525STID-PWD (Plastic, transom with speed/temp sensor) 1kW (Optional Matching Box, MB1100 may be required) 50/200 kHz: 50/200-1T, 50/200-12M	1/2/3 kW 28 kHz: 28F-8, 28BL-6HR, 28BL-12HR 38 kHz: 38BL-9HR, 38BL-15HR 50 kHz: 50B-6/6B, 50B-9B, 50BL-12HR, 50BL-24HR 68 kHz: 68F-8H, 68F-30H 82 kHz: 68B-8B, 68B-10, 88F-126H 107 kHz: 100B-10R 150 kHz: 100B-12H 200 kHz: 200B-5S, 200B-8/8B, 200B-12H 50/200 kHz: 50/200-1T	2 kW Dual-Band CHIRP PM111LH, PM111LHW, PM111LM, PM411LWM, R109LH, R109LHW, R109LM, R111LH, R111LH, R409LWM 2/3 kW Dual-Band CHIRP CM599LH, CM599LHW, CM599LM, R509LH, R509LHW, R509LM, R599LH, R599LM 2 kW Single-Band CW 28BL-6HR, 38BL-9HR, 50BL-12HR, 82B-35R, 88B-10, 200B-8/8B 3 kW Single-Band CW 28BL-6HR, 38BL-15HR, 50BL-24HR, 68F-30H, 100B-10R, 150B-12H 5 kW Single-Band CW* 28BL-6HR, 38BL-15HR, 50BL-24HR, 68F-30H, 100B-10R, 150B-12H 5 kW Single-Band CW* 28F-72**, 50F-70** *Rated power of these transducer is 5/10 kW, but actual output power from DI-FFAMP is 3 kW. Not compatible with TZT9F. **Booster Box BT-5 is needed for these transducers.		

Network Fish Finder/Bottom Discrimination Sounder BBDS1 1.3 kg 2.9 lb



Network Fish Finder DFF3 3.8 kg 8.4 lb

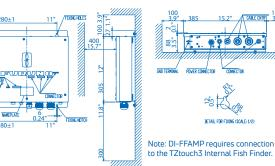


Network Sounder Power Amplifier DI-FFAMP

0

280+1

6.3 kg 13.9 lb

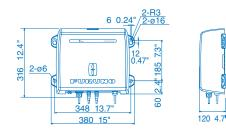


Specifications - NavNet Series Multi Beam Sonar | AIS Reciever & Transponder

MODEL	NETWORK MULTI BEAM SONAR	
MODEL	DFF-3D	
TRANSCEIVER & DISPLAY		
Display Mode	Cross Section, Triple/Single Beam Sounder, Side Scan, 3D Sounder History, PBG (Personal Bathymetric Generator)	
Frequency	165 kHz	
Beam Angle	60° Port/Stbd, 120° total	
Detection Range	200 m* (Side beam best performance) 300 m* (Main beam directly under boat) * Depending on bottom type and water conditions.	
Range Scale	5-1,200m	
INTERFACE		
LAN	1 port, Ethernet 10/100Base-TX	
External KP	1 port (optional external KP kit required)	
ENVIRONMENT		
Temperature	-15°C to +55°C	
Waterproofing	IP55	
POWER SUPPLY		
	12-24 VDC, 1.4-0.7 A	
TRANSDUCER		
	165T-B54 or 165T-SS54 (thru-hull mount), or 165T-TM54 (transom mount) Combo Transducers: 165T-50/200-SS260 (thru-hull mount), 165T-265LH-PM488 (pocket mount), or 165T-50/200-TM260 (transom mount)	

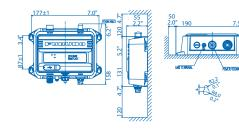
MODEL		AIS RECEIVER	CLASS-B+ AIS TRANSPONDER FA-70	
		FA-40		
STANDARDS			·	
		IEC 60945 Ed.4 IMO MSC.140 (76) ITU-R M.1371-5, EN 303 413 V1.1.1 EN 301 843-1 V2.2.1 IEC 60945 Ed.4+CORR.1, IEC 62368-1 Ed.3	IMO MSC.140 (76) ITU-R M.1371-5, DSC: ITU-R M.825-3 IEC 62287-1 Ed.3.0, IEC 62287-2 Ed.2.0, EN 303 - V1.1 EN 301 843-1 V2.2.1 IEC 60945 Ed.4+CORR.1, IEC 62368-1 Ed.3, IEC 62311 Ed.1+Ed.2	
TRANSPONDER U	NIT* *FA4	D: RECEIVER UNIT		
TX/RX Frequency (FA40:	RX Frequency)	156.025 to 1	62.025 MHz	
Output Power			5W or 1W(SOTDMA), 2W(CSTDMA)	
Channel Spacing		25 kHz	25 kHz	
GPS RECEIVER				
Receiving Channels	5		12 channels, SBAS 2 channels, 14 satellites track	
Rx Frequency			1575.42 MHz	
Rx Code			C/A code	
Position Accuracy			13 m (2 drms, HDOP <= 4)	
INTERFACE			-	
NMEA0183	Input	ACA, ACK, AIQ, DTM, GBS, GGA, GLL, GNS, HDT, OSD, RMC, SSD, THS, VBW, VSD, VTG	ABM, ACK, AIQ, BBM, HDT, SSD, THS, VSD (ABM, BBM: SOTDMA only)	
	Output	ABK, ACA, ACS, ALR, GGA, GLL, RMC, SSD, TXT, VDM, VDO, VER, VSD, VTG	ABK, ACA, ACS, ALR, GGA, GLL, RMC, SSD, TXT, VI VDO, VER, VSD, VTG	
NMEA2000	Input	059392, 059904, 060160, 060416, 060928, 065240, 126208, 127250	059392, 059904, 060160, 060416, 060928, 065240, 126208, 127250	
	Output	059392, 059904, 060928, 126208, 126464, 126992, 126993, 126996, 126998, 127258, 129025, 129026, 129029, 129038, 129039, 129040, 129041, 129540, 129792, 129793, 129794, 129795, 129796, 129797, 129798, 129800, 129801, 129802, 129803, 129804, 129805, 129806, 129807, 129809, 129810, 129811, 129812, 129813	059392, 059904, 060928, 126208, 126464, 126992, 126993, 126996, 126998, 127258, 12902 129026, 129029, 129038, 129039, 129040, 12900 129540, 129792, 129793, 129794, 129795*, 12975 129797, 129798, 129800, 129801, 129802, 12980 129804*, 129805, 129806, 129807, 129809, 1298 129811, 129812*, 129813* (*SOTDMA mode only	
ENVIRONMENT				
Temperature	Antenna Unit	-25°C to +70°C	-25°C to +70°C	
	Other Units	-15°C to +55°C	-15°C to +55°C	
Waterproofing	Antenna Unit	IP56		
	Other Units	IP55		
POWER SUPPLY				
Transponder Unit (FA40	: Receiver Unit)	12-24 VDC, 0.30.2 A	12-24 VDC, 1.8-0.9 A	
Display Unit:				

Network Multi Beam Sonar DFF-3D



FA-40/70 AIS Receiver

3.0 kg 6.6 lb



1.5 kg 3.3 lb



BEWARE OF SIMILAR PRODUCTS

All brand and product names are trademarks, or service marks of their respective holders.

FURUNO ELECTRIC CO., LTD. Japan www.furuno.com U.S.A. www.furunousa.com

FURUNO PANAMA S.A. Republic of Panama www.furuno.com.pa Finland www.furuno.fi

FURUNO (UK) LIMITED U.K. www.furuno.co.uk

FURUNO U.S.A., INC.

FURUNO NORGE A/S Norway www.furuno.no **FURUNO DANMARK A/S** Denmark www.furuno.dk

FURUNO FINLAND OY

Poland www.furuno.pl

Germany www.furuno.de

FURUNO POLSKA Sp. Z o.o.

FURUNO SVERIGE AB Sweden www.furuno.se

> FURUNO ITALIA S.R.L. Italy www.furuno.it

> > FURUNO HELLAS S.A. Greece www.furuno.gr

FURUNO FRANCE S.A.S.

France www.furuno.fr

FURUNO ESPAÑA S.A.

Spain www.furuno.es

FURUNO DEUTSCHLAND GmbH FURUNO (CYPRUS) LTD Cyprus www.furuno.com.cy FURUNO SHANGHAI CO., LTD. China www.furuno.com/cn

FURUNO CHINA CO., LTD. Hong Kong www.furuno.com/cn

FURUNO KOREA CO., LTD Когеа

> FURUNO SINGAPORE Singapore www.furuno.sg

PT FURUNO ELECTRIC INDONESIA Indonesia www.furuno.id

FURUNO ELECTRIC (MALAYSIA) SDN. BHD. Malaysia www.furuno.com/my

SPECIFICATIONS SUBJECT TO CHANGE WITHOUT NOTICE

Catalog No. CA000001641 B-2209LB Printed in Japan